



GENCADE MODERNIZATION AND UPDATE ON PREDICTION CAPABILITY AND UNCERTAINTY ESTIMATION OF LONG-TERM SHORELINE EVOLUTION

INLET ENGINEERING TOOLBOX

Yan Ding, Richard Styles, Sung-Chan Kim, Rusty Permenter

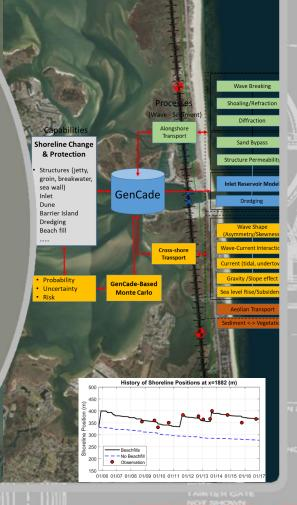
District PDT Members: Jeffrey Gilbert, Randall Wise (NAP), Jesse Hayden (DNREC)

Kathy Griffin HQ Navigation Business Line Manager

US Army Corps of Engineers

Eddie Wiggins

Technical Director

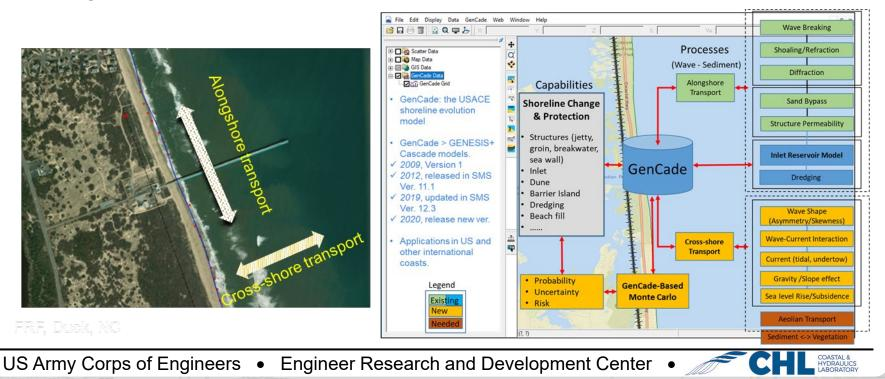




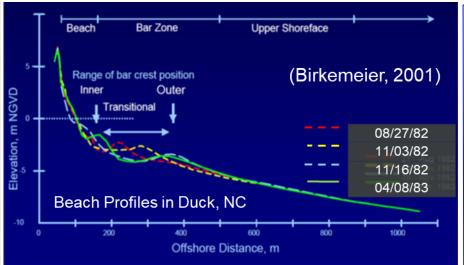
BLUF



This newly-developed <u>cross-shore sediment transport</u> modeling capability has improved GenCade's accuracy for long-term shoreline evolution simulation. <u>Probabilistic shoreline change</u> <u>modeling</u> provide users a new application tool to quantify uncertainty and risk of shoreline changes. <u>Model V&V</u> is crucial to development of a robust GenCade model.



Cross-Shore Sediment Transport Using Nonlinear Wave Shape Model



Contributors to Cross-Shore Transport:

- Orbital motion of small waves (onshore)
- Sandy bar migration (on-offshore directions)
- Undertow due to high-energy waves (offshore)
- Overwash and overtopping
- Gravitational Slope Effect (offshore)

Nonlinear Wave Shape model: Near-bed horizontal orbital velocity (Abreu et al 2010, Ruessink et al. 2012)

$$U_0^{(m)}(t) = U_w f \frac{\sin(\omega t) + \frac{r \sin \varphi_w}{1 + \sqrt{1 - r^2}}}{1 - r \cos(\omega t + \varphi_w)}$$

US Army Corps of Engineers • Engineer Research and Development Center



$$\phi = \frac{\alpha_D}{1-p} (Q_V + Q_C + Q_D)$$

 Q_{ν} and Q_{c} are the net sediment transport due to waves and currents (Bailaid & Inman 1981, Hsu et al. 2006)

 α_{D} = empirical parameters (=1~2)

$$Q_{V} = \frac{C_{W}}{(s-1)g} \left(\frac{\varepsilon_{B}}{\tan \varphi} < \left| \overset{\mathbf{r}}{U}_{0} \right|^{2} U_{0,x} > + \frac{\varepsilon_{S}}{W_{0}} < \left| \overset{\mathbf{r}}{U}_{0} \right|^{3} U_{0,x} > \right)$$

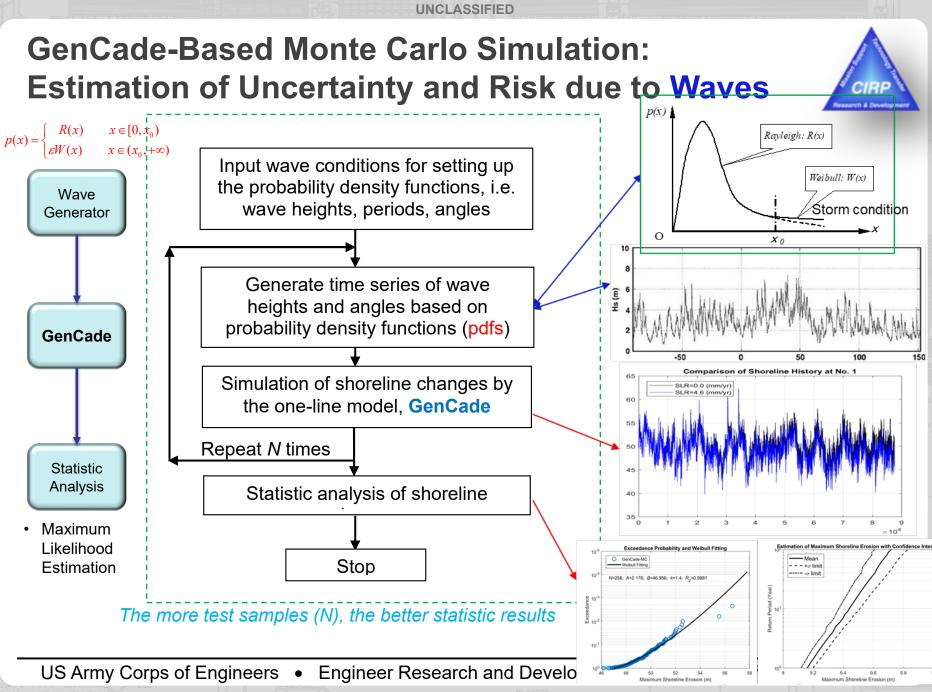
$$Q_{C} = \frac{C_{C}}{(s-1)g} \left(\frac{\varepsilon_{B}}{\tan \varphi} < \left| \overset{\mathbf{r}}{U}_{t} \right|^{2} U_{x} > + \frac{\varepsilon_{S}}{W_{0}} < \left| \overset{\mathbf{r}}{U}_{t} \right|^{3} U_{x} > \right)$$
Energy Dissipation Wave Skewness

 C_w , C_C , ε_B , ε_S = empirical parameters (Fernández-Mora et al. 2015)

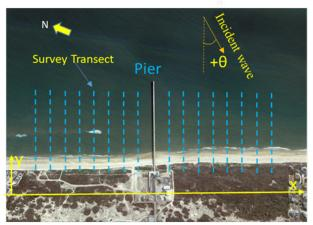
$$U_{0}(t) = (U_{undertow} + U_{0}^{\prime \prime}(t)\cos\theta)i + (U_{alongshore} + U_{0}^{\prime \prime}(t)\cos\theta)j$$

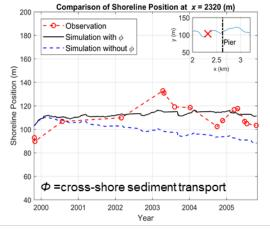
 $U_{\it undertow}$ undertow current (Kuriyama 2010) Q_D : a diffusive transport due $\lambda_d v \tan \beta$ to downslope move of sand:

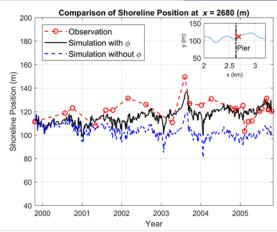
 $Q_D = \frac{r_d}{\tan \varphi (\tan \varphi - \tan \beta)}$



V&V (Model Skill) of Shoreline Changes (1999-2006) in Duck, NC

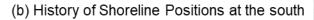


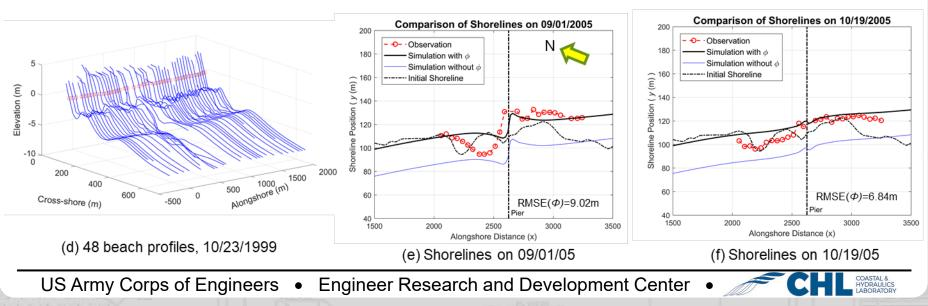




(a) Study site at FRF, Duck, NC

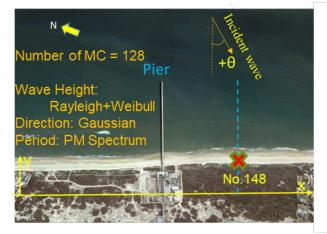
(b) History of Shoreline Positions at the north



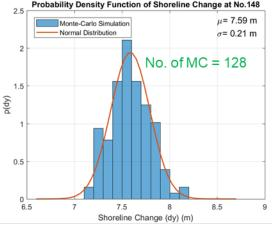


Monte-Carlo Simulation and Uncertainty of Shoreline Changes in Duck, NC

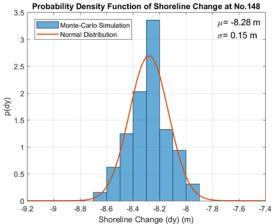




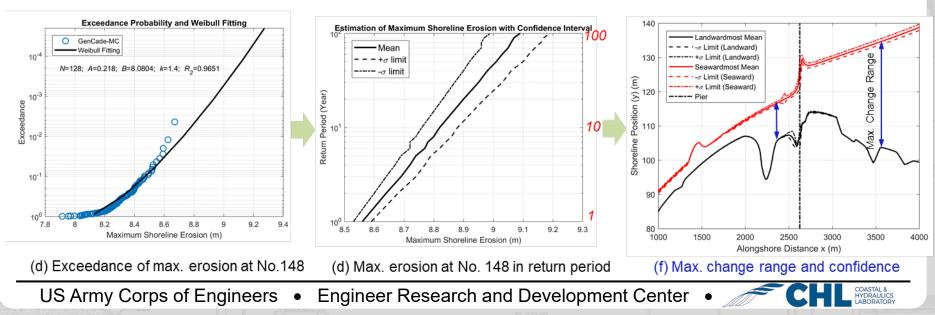
(a) Study site at FRF, Duck, NC



(b) Probability of seawardmost change



(c) Probability of landwardmost change



Profiles of Shoreline Positions on 15-Jun-2006

(A) Shorelines, 06/15/2006

Modeling of Shoreline Change near Indian River Inlet

1000

900

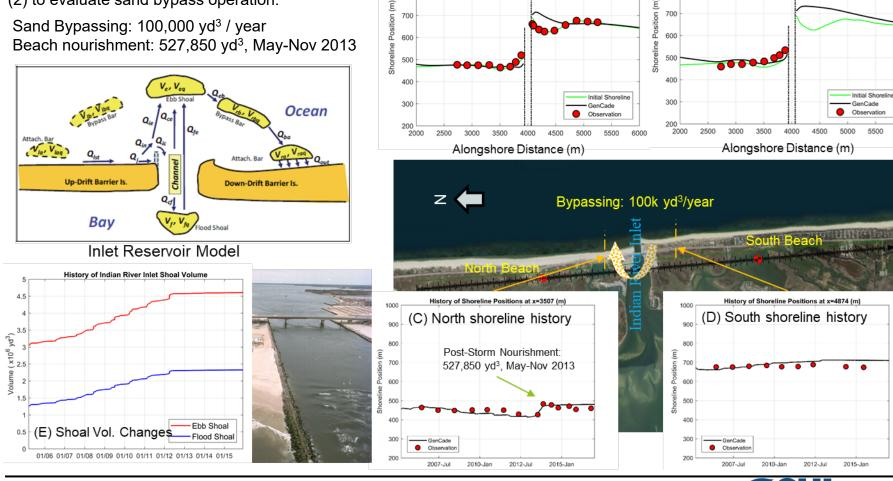
800

700

600

Objectives: (1) to validate the GenCade model by using shoreline survey data provided by NAP and DNREC (Gilbert, Eisemann, & Dunkin, 2018), and (2) to evaluate sand bypass operation.

Sand Bypassing: 100,000 yd³ / year Beach nourishment: 527,850 yd³, May-Nov 2013



US Army Corps of Engineers • Engineer Research and Development Center COASTAL & HYDRAULICS

Profiles of Shoreline Positions on 15-Nov-2013

(B) Shorelines, 11/15/2013

1000

900

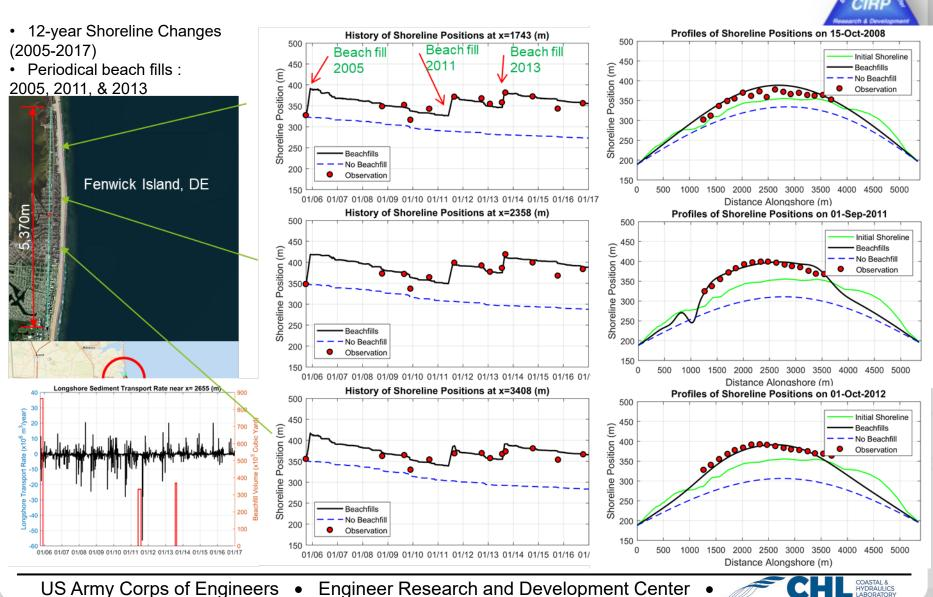
800

600

ŝ

Position 700

Long-term Shoreline Change in Fenwick Island, DE



UNCLASSIFIED

8

Summary



FY19 Major advances

- Development and validation of cross-shore transport model
- Simulation of long-term shoreline changes in DE coast (modeling inlet sediment exchange, beach fill events)
- Observation Datasets of Shorelines in Duck, NC, and DE coasts
- Release new GenCade, Short Course in Coastal Sediment'19, Technical Transfer
- Publications: TN (2), JA (1), Conference Papers (2), Conference Presentations (5), Short Course materials (tutorial cases, ppts)

FY20 2-3 key products/advances

- Develop New User Interface in SMS for new capabilities (Cross-shore, SLR, etc)
- Develop a dynamic interface for GenCade Monte-Carlo simulation (new codes for maximum likelihood estimation are needed)
- Test and release codes
- Develop and validate a regional-scale GenCade model for simulating shoreline evolution on the entire Delaware coast (focus on inlet model and including all the coastal protection practices)
- Version Control, Technical Transfer, Documentation

